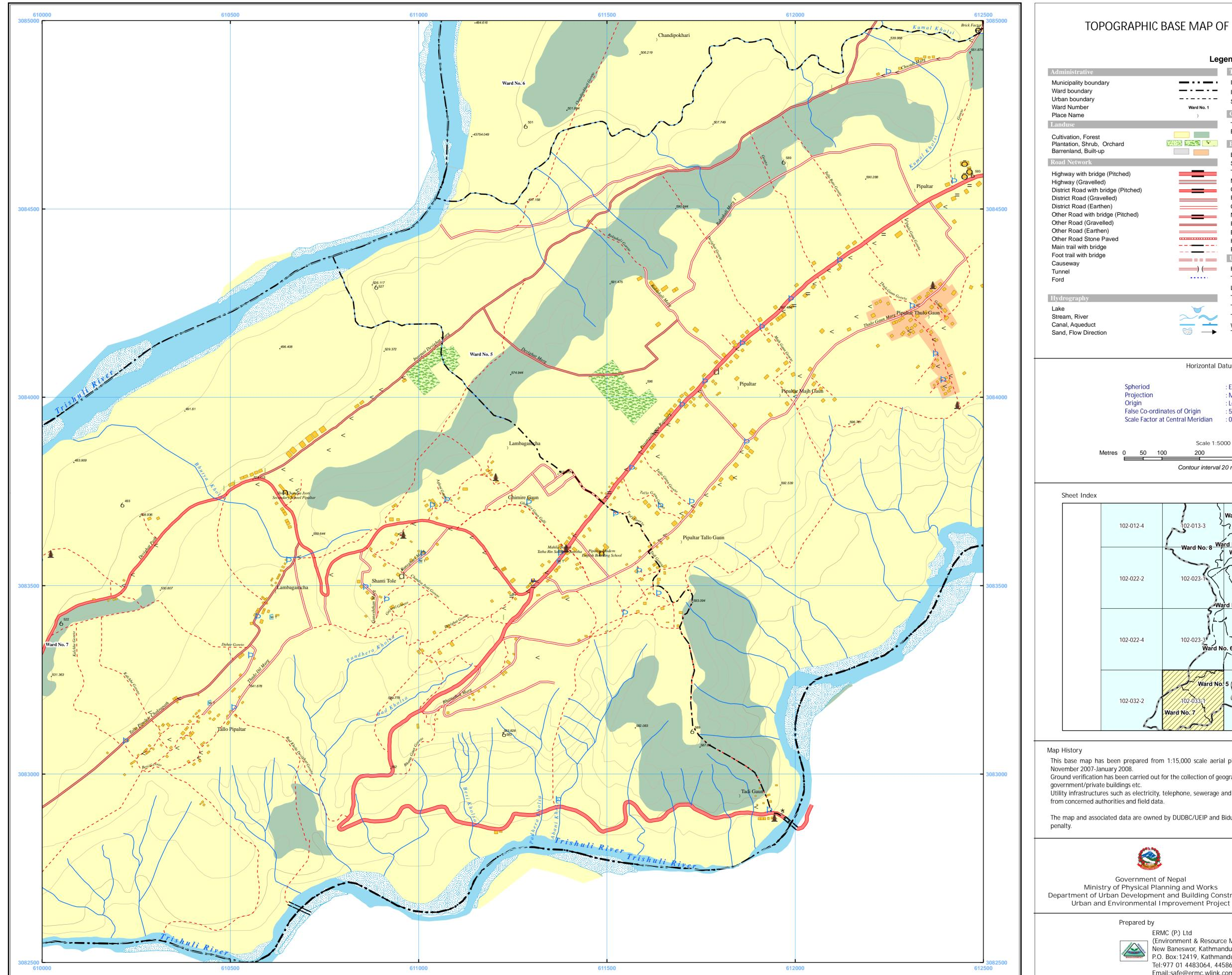
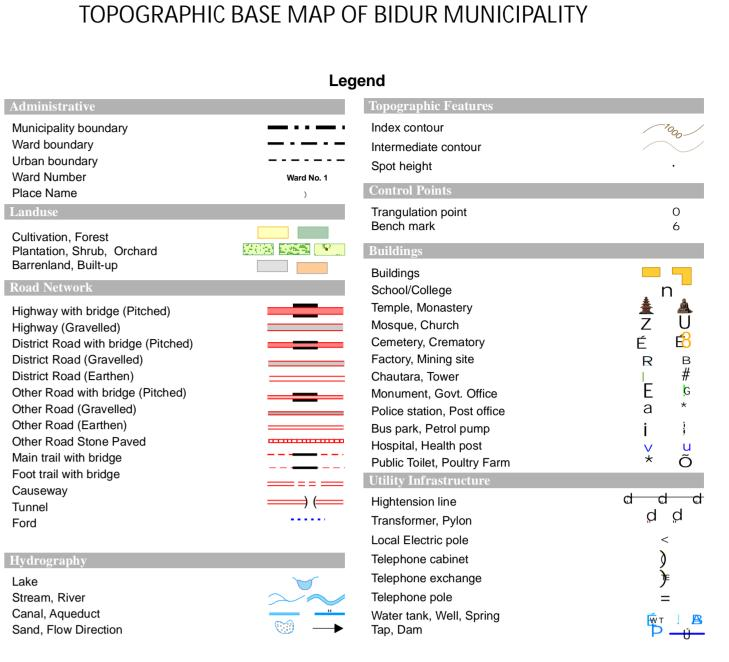
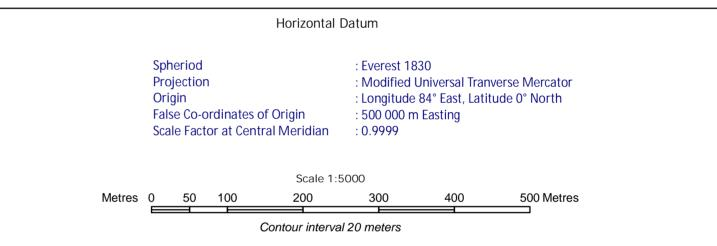
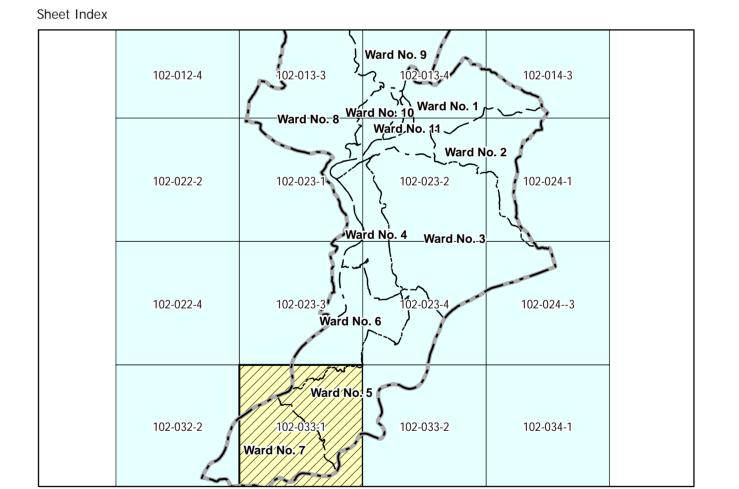
SHEET NO. 102-033-01 Scale 1:5000 **PIPALTAR**









This base map has been prepared from 1:15,000 scale aerial photographs of 1999 and updated from field verification in Ground verification has been carried out for the collection of geographical names, place names, government/private institutions,

Utility infrastructures such as electricity, telephone, sewerage and water supply were incorporated from information collected

The map and associated data are owned by DUDBC/UEIP and Bidur Municipality. Unauthorized publication and use is liable to



Government of Nepal Ministry of Physical Planning and Works Department of Urban Development and Building Construction



(Environment & Resource Management Consultant) New Baneswor, Kathmandu Nepal P.O. Box:12419, Kathmandu Tel:977 01 4483064, 445863, Fax 977 01 4483064 Email:safe@ermc.wlink.com.np, http://www.ermcnepal.com