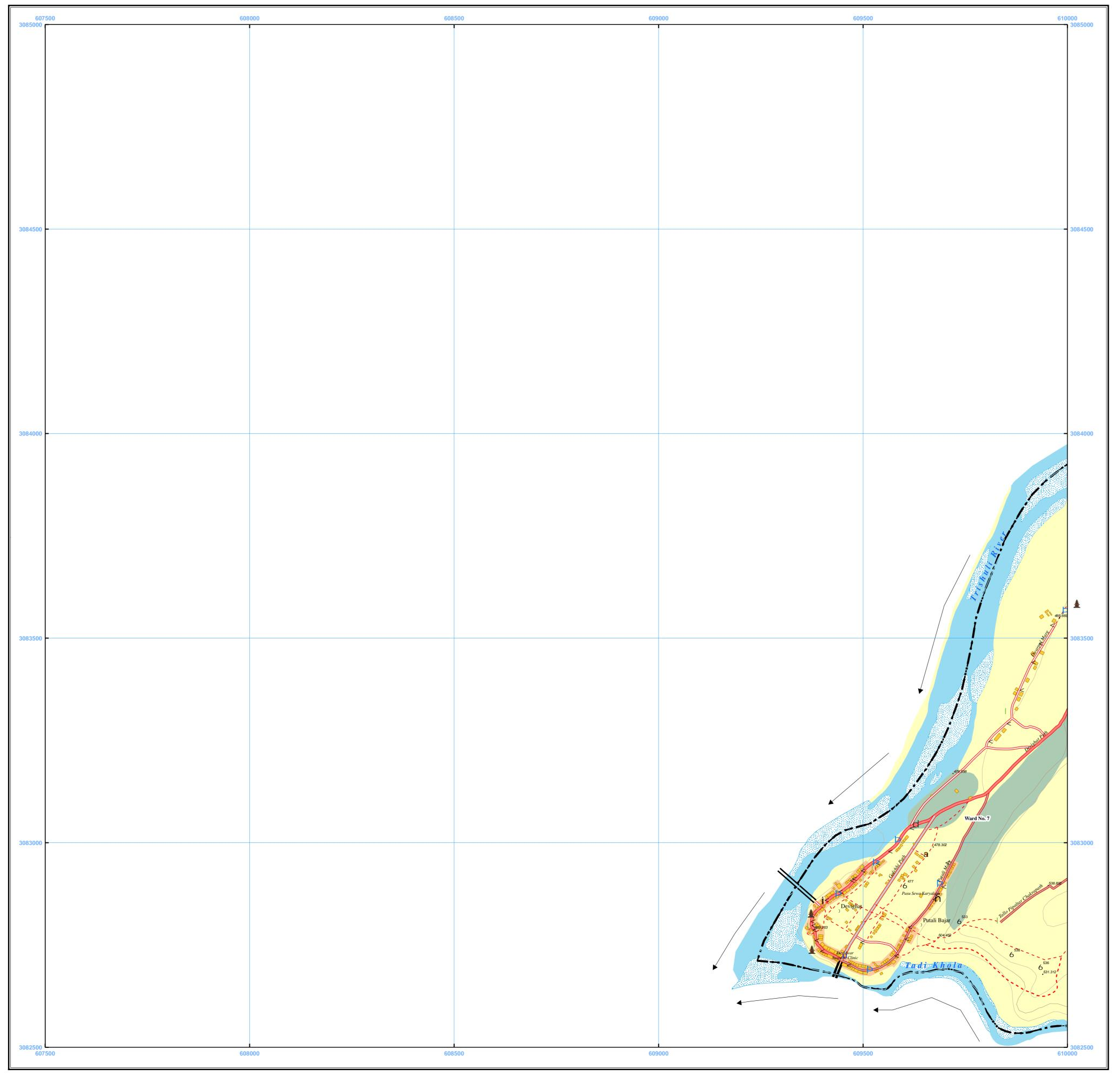
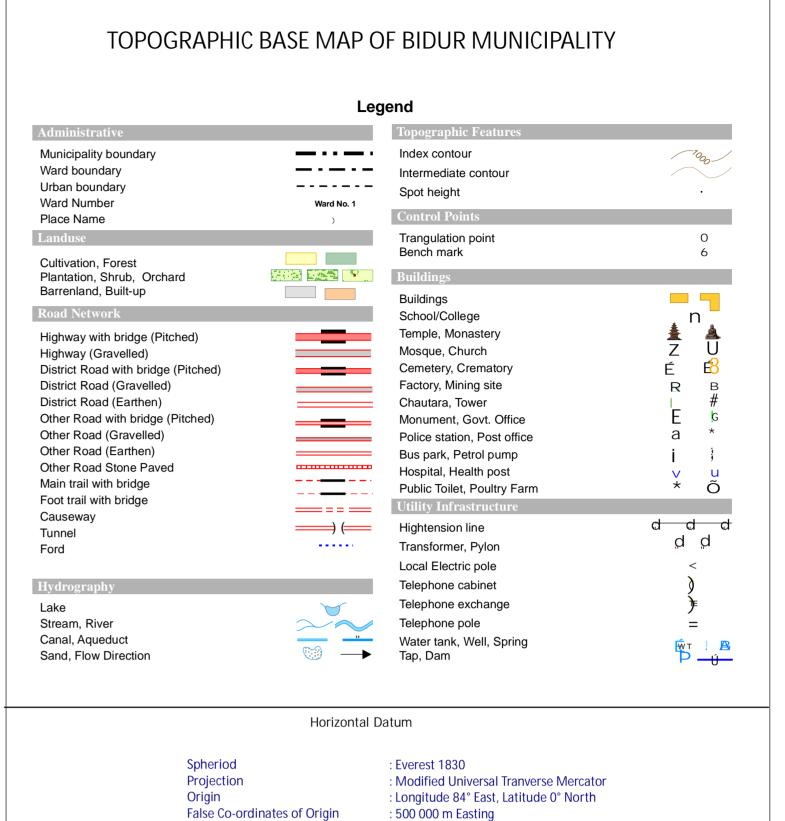
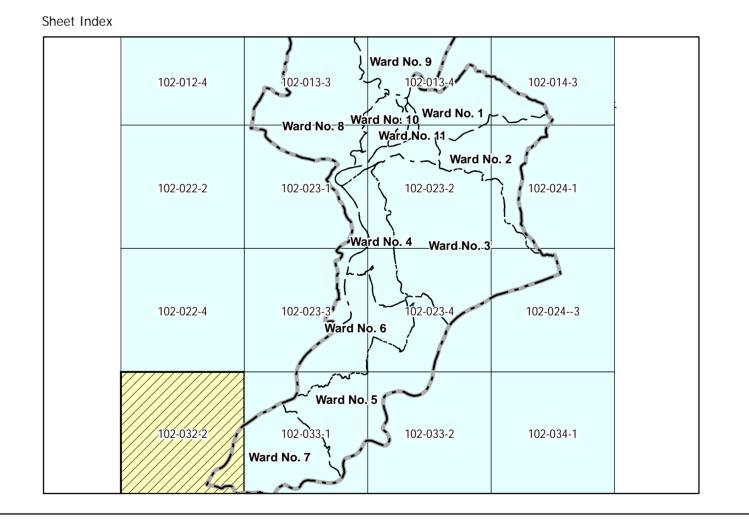
Scale 1:5000 **DEVIGHAT SHEET NO. 102-032-02**







Scale Factor at Central Meridian : 0.9999

Metres 0 50 100 200 300 400 Contour interval 20 meters

Scale 1:5000

This base map has been prepared from 1:15,000 scale aerial photographs of 1999 and updated from field verification in November 2007-January 2008. Ground verification has been carried out for the collection of geographical names, place names, government/private institutions,

government/private buildings etc. Utility infrastructures such as electricity, telephone, sewerage and water supply were incorporated from information collected from concerned authorities and field data.

The map and associated data are owned by DUDBC/UEIP and Bidur Municipality. Unauthorized publication and use is liable to



Government of Nepal Ministry of Physical Planning and Works Department of Urban Development and Building Construction Urban and Environmental Improvement Project



Prepared by

(Environment & Resource Management Consultant) New Baneswor, Kathmandu Nepal P.O. Box:12419, Kathmandu Tel:977 01 4483064, 445863, Fax 977 01 4483064 Email:safe@ermc.wlink.com.np, http://www.ermcnepal.com